



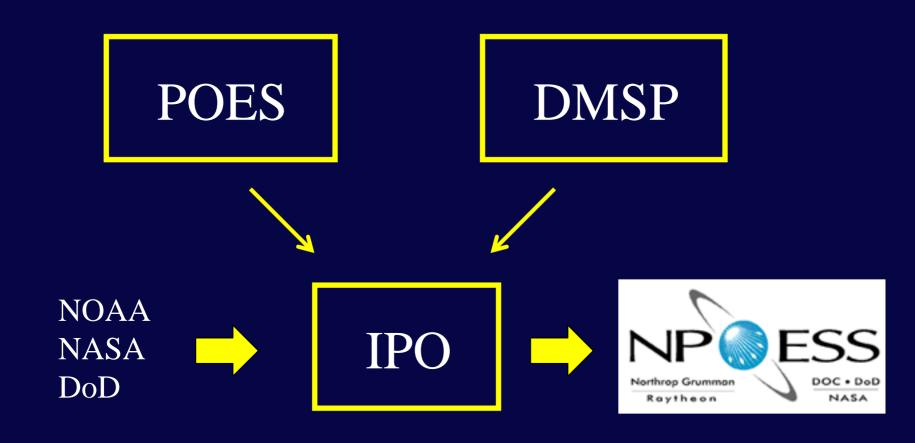
NPP DataVisualization using McIDAS-V

Tommy Jasmin, Tom Rink, and Tom Achtor

http://www.ssec.wisc.edu/mcidas/software/v/



Big Decision in 1994



NPOESS Satellites – Original Plan

NPP

C1

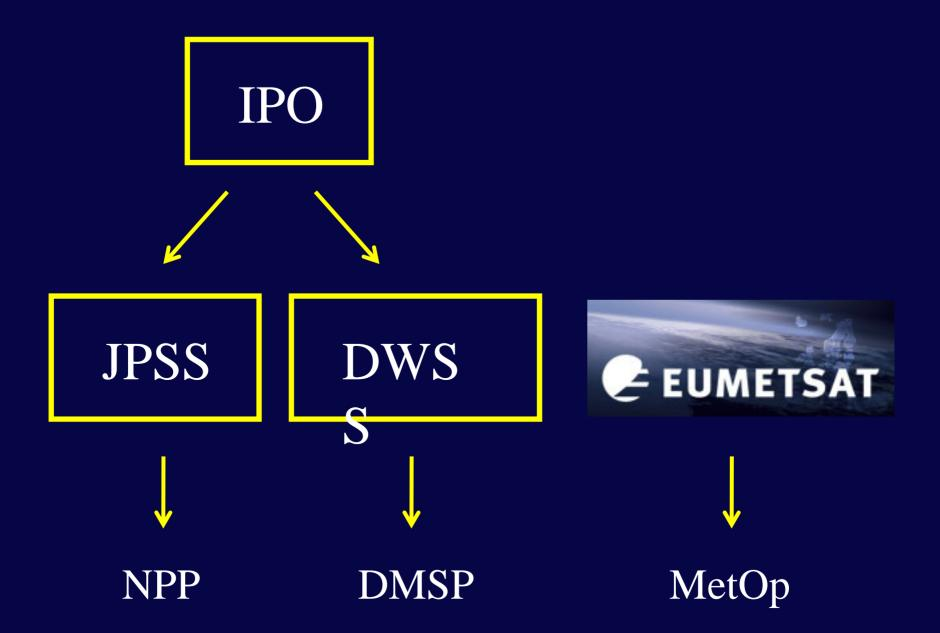
C2

C3

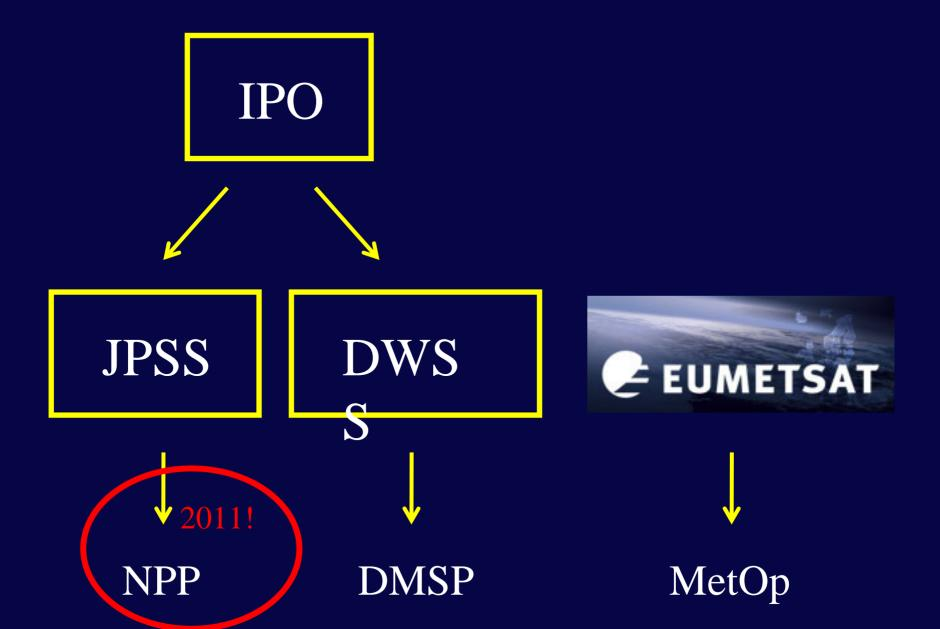
C4



Fast-Forward to NOW



Fast-Forward to NOW



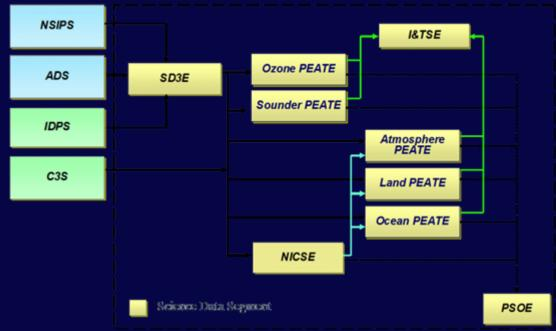
Data Acquisition, Part 1



Data Acquisition, Part 2

UW Space Science & Engineering Center hosts the NPP Atmosphere Product Evaluation and Test Element(PEATE): A system for creating and evaluating Atmosphere and Cloud Climate Data Records (CDRs).





NPP data visualization in McIDAS-V

We developed 3 main pieces to accomplish this

1) Data Chooser

- Way to select data
- Decide if all pieces needed are present
- 2) McIDAS-V Compatible Data Adapter
 - Get selected data loaded, organized in memory
 - Apply metadata: geolocation, scales, offsets, etc.
- 3) Granule Aggregator
 - Time ordering of product granules
 - Cross-granule spatial sub-setting

NPP Data Chooser

• Is there valid, displayable NPP data on this computer?

User navigates to data directory

If a file looks like an NPP Product, and...

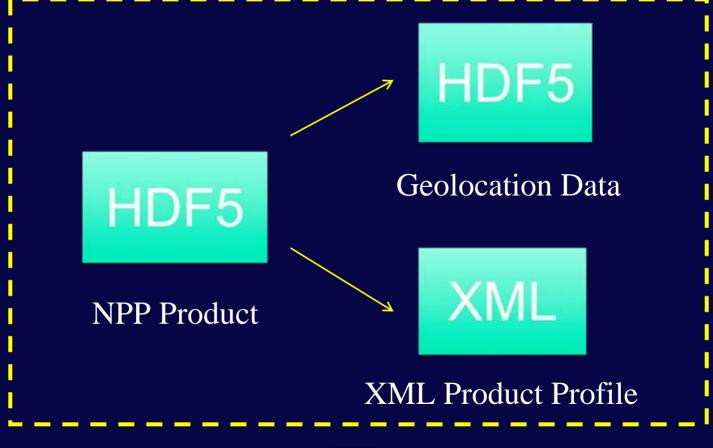
If we can find the associated geolocation data, and...

If we can find the associated XML Product Profile

YES, we can show this data

Assumption for now: All 3 pieces reside in current directory

NPP Data Source Object





McIDAS-V Data Object

Granule Aggregator

Lets user select arbitrary set of granules for display.

Once loaded, the full McIDAS-V capabilities are available, including:

- Sub-setting
- Reprojecting
- Formulas
- Saving data



Conclusions

- In a short time, we've added support for JPSS data in McIDAS-V, a powerful, free, scientific data visualization and analysis software package.
- Details of how to access, select, and manipulate JPSS data for use in McIDAS-V will be driven by the needs and desires of the user community.