

Royal Netherlands Meteorological Institute *Ministry of Infrastructure and Waterworks*

WMO CGMS Scatterometer action

Ad.Stoffelen@knmi.nl

Paul Chang (NOAA) CEOS OSVW-VC Raj Kumar (ISRO) CEOS OSVW-VC Stefanie Linow (EUMETSAT) CEOS OSVW-VC Régis Bordes (EUMETSAT) IWWG/CGMS Steve Wanzong (NOAA) IWWG/CGMS

IWW15, 12-16 April 2021



CGMS-48 Action on SCAT task team

WMO/CGMS at its 48th meeting defined the actions below:

CGMS-48 actions – Plenary Session					
Actionee	AGN item	Action#	Description	Deadline	Status
CGMS members	7.3	A48.	CGMS members to provide point(s) of contact to be part of the SCAT task team (together with Ad Stoffelen, OSVW-VC (Co-chairs Paul Chang/NOAA, Raj Kumar/ISRO, Stefanie Linow/EUM), and IWWG (Co-chairs Regis Bordes/Steve Wanzong),		OPEN
SCAT task team	7.3	A48.	SCAT task team to present the Terms of Reference, and roadmap for the work to CGMS-49 plenary for endorsement	CGMS-49	OPEN

- Use IOVWST (NASA based) and IWW15 (serves WMO CGMS) as discussion venues
- Terms of Reference and roadmap to be presented in CGMS-49 Plenary
- ➤ The CGMS links to the WMO WIGOS 2040 view to optimize and exploit satellite missions for meteorological, ocean and climate applications
- ➤ Based on capabilities and broad user application requirements in WMO OSCAR, operational aspects, other user aspects (standards, RFI), outreach and training
- ➤ All above authorities and acronyms are explained in the following slides
- Contact me at your earliest convenience when interested in ToR or Roadmap





CGMS and GSICS

This came out from the OSVW presentation at CGMS-48 WG II. Questions were raised on the need to do something in GSICS:

4.1.6	Establish mechanisms for cross-	GSICS	
	calibrating scatterometers across		
	the constellation.		

CGMS HLPP (High Level Priority Plan):

GSICS	WGII	WGII	OSVW to present at	2021 11 Mar:	Mar	OPEN	4.1.6
OSVW	/4	/A48.	next GSICS meeting	OSVW have	2021		
		10	the potential and	been invited?			
			potential benefits				
			and issues of cross-	2021 Jan: OSVW			
				group to be			
			scatterometer data	invited to the next			
			(at the GSICS	GSICS meeting.			
			annual meeting).				



Current CGMS SCAT Task Team

- Ad Stoffelen (KNMI, lead)
- Paul S Chang (NOAA)
- Raj Kumar Sharma, ISRO
- Régis Borde(EUMETSAT)
- Steve Wanzong (UW-Madison/SSEC/CIMSS)
- Stefanie Linow (EUMETSAT)
- Ernesto Rodriguez (NASA)
- Svetla Hristova (NASA)
- Fangli Du (CMA)
- Jian Shang(CMA)
- Heikki Pohjola (WMO)
- NSOAS?





Roadmap (TBD)

- Priorities based on user requirements (IOVWST, IWWg, SAF, ..)
- Recommendations on optimization/exploitation Virtual Constellation (i.c.w. CEOS)
 - Missions and LST, diurnal cycle, intercalibration, risk, redundancy, expert community support
 - Data exchange, ground segment, timeliness
 - Comparison studies, intercalibration, validation, verification standards
 - Open version-controlled software
 - Mission monitoring, visualization
 - Transparancy in processing, standards, user guidance, user access
 - Service messages, nowcasting alerts
 - Gridded products
- Radio Frequency Interference (RFI)
- ... your input is welcome





Terms of Reference OSW group (TBD)

- Ocean Surface Winds (OSW) are obtained by scatterometers, SARs and radiometers
- The CGMS OSW group provides a forum for the exchange of information on polarorbiting satellite ocean wind missions, such as reporting on current satellite status and future plans, data exchange matters, operations, intercalibration of sensors, processing algorithms, products and their validation, and data transmission standards
- CGMS OSW harmonizes to the extent possible satellite mission parameters such as orbits, sensors, data formats and ground segment
- ➤ CGMS OSW encourages complementarity and compatibility through cooperative mission planning, consolidated meteorological data products and services and the coordination of space and data related activities, thus complementing the work of other international satellite coordinating mechanisms
- ➤ The CGMS OSW group may convene as subgroup of the bi-annual IWWG, being informed by the NASA IOVWST and CEOS Ocean Surface Vector Wind Virtual Constellation
- The CGMS OSW group interacts with the CGMS plenary and informs CEOS VC
- ➤ The CGMS OSW group has a chairman and a secretary, coordinating the information exchanges, actions and recommendations



Context of authorities

- > WMO
- > OSCAR
- ➤ WIGOS 2040
- > CGMS
- > IWWG, in particular the new ToR
- > GSICS
- > IOVWST
- > CEOS
- CEOS microwave
- Coordination
- Way forward





public.wmo.int

Our mandate

Programmes

Projects

Resources

Media Events

About us

Community Platform

Reform

Search

Home — Our mandate — Focus areas



Focus areas

Tags: Applications Data exchange Technology transfer Environment Natural hazards Observations Oceans

Within its mandate in the areas of weather, climate and water, WMO focuses on many different aspects and issues from observations, information exchange and research to weather forecasts and early warnings, from capacity development and monitoring of greenhouse gases to application services and much, much more.

Many links to ocean winds

Weather Climate Water







Vision for the WMO Integrated Global Observing System in 2040

2019 edition



WIGOS 2040

community.wmo.int/vision2040

1. INTRODUCTION	1
1.1 Purpose and scope	1
1.2 Key drivers for weather, water and climate services	. 1
1.3 Trends in capabilities and requirements for service delivery	3
1.4 WIGOS principles and design drivers	
1.5 The role of integration in WIGOS	. 6
1.5.1 Integrated network design.	6
1.5.2 Integrated, multi-purpose observing networks	
1.5.3 Integrated observing system providers	
1.5.4 WIGOS as a system of tiered observing networks	
1.5.5 Integrated space-based and surface-based observing systems	
1.6 Conclusion	
2. SPACE-BASED OBSERVING SYSTEM COMPONENT	
2.1 Introduction	
2.2 Trends and issues	
2.2.1 User requirements	
2.2.2 System capabilities	
2.2.3 Evolution of satellite programmes	
2.3 Description of the space-based observing system component	
3. SURFACE-BASED OBSERVING SYSTEM COMPONENT	
3.1 Introduction	
3.2 Trends and issues	
3.3 Evolution of the surface-based observing system component	
ANNEX ORSERVING NETWORK DESIGN PRINCIPLES	3

➤ Links to CEOS and IOVWST, but includes further user aspects, e.g., on nowcasting and NWP





OSCAR

www.wmo-sat.info/oscar/variables/view/wind_vector_near_surface

Observing Systems Capability Analysis and Review Tool

Observation Requirements Space-based Capabilities

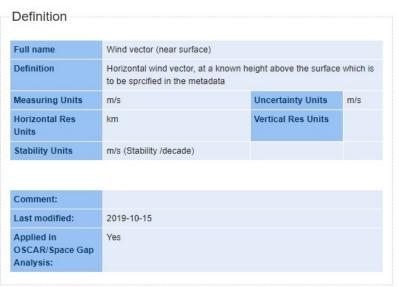
Surface-based Capabilities

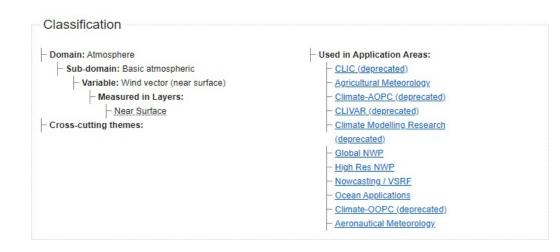
Analysis

Quick Search.

Overview Variables Requirements Layers Themes Application Areas

Variable: Wind vector (near surface)





Community consensus on capabilities

and requirements for ocean vector winds

Requirements defined for Wind vector (near surface) (19)

This tables shows all related requirements. For more operations/filtering, please consult the full list of Requirements Note: In reading the values, goal is marked blue, breakthrough green and threshold orange

Variable Layer App Area Uncertainty Stability / Hor Obs Timeliness Coverage \$ Val Source decade Res Res Date Cyc CLIC (deprecated) 1 m/s 12 h 30 d 1998-10-14 Wind vector (near 25 km Global ocean reasonable surface) Surface 1.7 m/s 39.7 km 15 h 38 d 29 5 m/s 100 km 24 h 60 d 321 Wind vector (near Near Global NWP 0.5 m/s 15 km 60 min 6 min Global ocean 2009-02-John Eyre 100 km 30 min 10 surface) Surface 2 m/s 6 h 250 km 12 h 6 h 3 m/s 0.5 m/s Wind vector (near High Res NWP 2 km 30 min 15 min Global land firm 2011-02-T Montmerle Near surface) Surface 1.077 m/s 10 km 60 min 30 min 01 3 h 2h 5 m/s 40 km Ocean Applications 0.5 m/s 5 km 6 min 5 min Global ocean reasonable JCOMM (Ali Wind vector (near Near surface) Surface 2 m/s 10 km 3 h 60 min 07 Mafimbo) 24 h 5 m/s 60 km 6 h



www.cgms-info.org/

The Coordination Group for Meteorological Satellites

Search	Q
--------	---

HOME ABOUT INITIATIVES SATELLITES NEWS MEETINGS PUBLICATIONS CONTACT US

Satellite status

Working Papers

CGMS-49

CGMS-48

HOME > ABOUT > OBJECTIVES

Objectives

The main goals of the coordination activities of the Coordination Group for Meteorological Satellites are to support operational weather monitoring and forecasting as well as climate monitoring, in response to requirements formulated by WMO, its programmes and other programmes jointly supported by WMO and other international agencies.

It is the policy of CGMS to coordinate satellite systems of its members in an end-to-end perspective, including protection of in-orbit assets and support to users - e.g. through appropriate training - as required to facilitate and develop shared access to and use of satellite data and products in various applications. This policy is reflected in the structure of the so called High Level Priority Plan (HLPP) initially endorsed by CGMS-40 plenary session in 2012, covering: Coordination of observing systems and protection of assets:

- 1. Coordination of observing systems and protection of assets
- 2. Data dissemination, direct read out services and contribution to the WIS product development
- 3. Enhance the quality of satellite-derived data and products
- 4. Outreach and training activities
- 5. Cross-cutting issues and new challenges

Charter

The objectives of CGMS are formalised within its Charter:

- CGMS provides a forum for the exchange of technical information on geostationary and polar-orbiting meteorological
 satellite systems and research & development missions, such as reporting on current meteorological satellite status and
 future plans, telecommunications matters, operations, intercalibration of sensors, processing algorithms, products and their
 validation, data transmission formats and future data transmission standards.
- CGMS harmonises meteorological satellite mission parameters (such as orbits, sensors, data formats and downlink frequencies) to the greatest extent possible.
- CGMS encourages complementarity, compatibility and possible mutual back-up in the event of system failure through
 cooperative mission planning, compatible meteorological data products and services and the coordination of space and
 data-related activities, thus complementing the work of other international satellite coordinating mechanisms.





The Coordination Group for Meteorological Satellites

www.cgms-info.org/



HOME

ABOUT

INITIATIVES

SATELLITES

NEWS MEETINGS

S PUBLICATIONS

CONTACT US

WORKING GROUPS

WORKING GROUP I: SATELLITE SYSTEMS AND OPERATIONS

> WORKING GROUP II: SATELLITE DATA AND PRODUCTS

WORKING GROUP III: OPERATIONAL CONTINUITY AND CONTINGENCY PLANNING

WORKING GROUP IV: DATA ACCESS AND END USER SUPPORT

SWCG: SPACE WEATHER COORDINATION GROUP

INTERNATIONAL SCIENCE WORKING GROUPS

INTERNATIONAL TOVS WORKING GROUP: ITWG

INTERNATIONAL PRECIPITATION WORKING GROUP: IPWG

INTERNATIONAL RADIO OCCULTATION WORKING GROUP: IROWG

> INTERNATIONAL WINDS WORKING GROUP: IWWG
INTERNATIONAL CLOUDS WORKING GROUP: ICWG

OTHER RELEVANT WORKING GROUPS OR TEAMS

> CEOS-CGMS JOINT WORKING GROUP ON CLIMATE



The Coordination Group for Meteorological Satellites

www.cgms-info.org/

Search	Q	

HOME ABOUT INITIATIVES SATELLITES NEWS MEETINGS PUBLICATIONS CONTACT

OBJECTIVES WORKING GROUP II

WG II is the forum where aspects of technical and scientific nature related to instrument calibration and products from satellites are discussed. The agenda is determined by a) papers that relate to actions and recommendations from previous meetings and b) by additional submissions of papers from delegates. New proposals for actions and recommendations emerging from the discussions at WG II are presented at the subsequent plenary session and, once adopted, are placed as action or recommendation on CGMS members. Terms of reference of WG II (as endorsed by CGMS-48 plenary, august 2020). WG II also serves as important link between the annual CGMS meetings and the CGMS international science working groups which provide regular reports and feedback to CGMS.

SCOPE OF WORKING GROUP IV

CGMS WG IV will provide a regular forum for CGMS agencies to address topics of interest in areas related to data access in general and the contribution to the WMO information system. The working group will address issues related to the dissemination systems, data formats and metadata exchange, and will also deal with the user interfaces and data access.



INTERNATIONAL WINDS WORKING GROUP

International Winds Working Group

Welcome to the International Winds Working Group website

The International Winds Working Group (IWWG) was established in 1991 and became a formal working group of the Coordination Group for Meteorological Satellites (CGMS) in 1994.

IWWG was initially established to focus on cloud track winds from geostationary data. As the satellite observing system has developed, the IWWG has broadened its interest to cover the range of wind datasets derived from current and future satellite missions. The main focus remains the atmospheric motion vectors produced by tracking features (clouds and water vapour) in geostationary and polar imagery sequences. Other winds datasets addressed by the group include: (i) ocean surface winds derived from radar backscatter and conical-scanning microwave radiometers (ii) data from research missions (e.g. MISR winds) and (iii) future datasets including wind profile information from space-borne lidar and 3-D wind fields derived from tracking features in clear sky moisture fields produced from future geostationary hyperspectral infrared sounders.

IWWG provides a forum to discuss and coordinate research and developments in data production, verification/validation procedures and assimilation techniques.

General Announcements	Latest News
15th INTERNATIONAL WINDS WORKSHOP April 12 - 16, 2021 Virtual IWW15 web page Abstract Deadline: Feb 1, 2021 Cisco Weboex	For older news items see the news archive Mar 2020: 9th NWP SAF AMV monitoring report released by the Met Office Dec 2018: Operational AMV Production Survey Jun 2018: Introduction to the Himawari-8 AMV Algorithm. Mar 2018: 8th NWP SAF AMV monitoring report released by the Met Office

HOME ABOUT US INFORMATION ACTIVITIES WORKSHOPS LINKS CONTACT US

HOME

AGENDA

ORAL PRESENTATIONS

POSTERS

One of the key meteorological parameters for weather forecasting, meteorological studies and climate applications is wind. It has therefore been a major task for the science and operational community to exploit the imagery data from satellites in order to derive Atmospheric Motion Vectors (AMVs) by tracking observed cloud and moisture features. The globally derived AMV fields are an established and essential product, especially for numerical weather prediction, and are complemented by other satellite-based observations of the atmospheric flow. The biennial International Winds Workshops are the forums used by the International Winds Working Group (IWWG) for co-operation in the operational and research community, and have strongly contributed to the improvement in quality of the derived wind fields.

The Workshop is an opportunity to present advances and new ideas in this specialised field. We therefore encourage participation from all organisations operating meteorological satellites, as well as from data users and the science community. Presentations on operational and experimental wind retrievals from satellite imagery data and their use for Numerical Weather Prediction, nowcasting, or in climatological applications are welcome. In addition, research work on wind retrievals from active and passive microwave instruments and active optical systems (lidar) is encouraged.

Workshop Organizers

The meeting is being organised by a joint Scientific Program Committee:

- Dr Régis Borde (Eumetsat), Co-chair
- Mr Steve Wanzong (UW-Madison/SSEC/CIMSS), Co-chair
- Dr Ad Stoffelen (KNMI)

To eliminate the need for a spam filter, all comments on presentations will need to be approved by the moderator, Steve Wanzong.













CGMS and ocean surface winds

- > Define WMO OSCAR requirements and contribute capabilities
 - Temporal coverage
 - Timeliness for NWP and nowcasting
 - Contribute user requirement and capability assessments

> CGMS

- Calibration, e.g., wind speed reference determination for user consistency of products
- Processing, e.g., open software
- Validation, verification, product comparison
- Standardization of service (formats, metadata, quality monitoring/assessment)
- User dissemination / training / guidance
- Mission planning and redundancy
- Carry out actions and make recommendations
- Inform, report and feedback
- Coordination IOVWST,CEOS, IWWG





Actionable CGMS members

- Current and prospective developers and operators of meteorological satellites;
- WMO, because of its unique role as representative of the world meteorological data user community, and other programmes jointly supported by WMO and other international agencies;
- Space agencies operating R&D satellites contributing to WMO programmes.

<u>CMA</u>	China Meteorological Administration
CNES	Centre National d'Etudes Spatiales
CNSA	China National Space Administration
<u>ESA</u>	The European Space Agency
EUMETSAT	EUMETSAT
<u>IMD</u>	India Meteorological Department
IOC-UNESCO	Intergovernmental Oceanographic Commission - UNESCO
<u>ISRO</u>	Indian Space Research Organisation
JAXA	Japan Aerospace Exploration Agency
JMA	Japan Meteorological Agency
KMA	Korea Meteorological Administration
NASA	National Aeronautics and Space Administration
NOAA	National Oceanic and Atmospheric Administration
ROSCOSMOS	Russian Federal Space Agency
ROSHYDROMET	Russian Federal Service for Hydrometeorology and Environmental Monitoring
<u>wmo</u>	World Meteorological Organization

Observers

CSA	Canada Space Agency
ENV CAN	Environment Canada
<u>GCOS</u>	Global Climate Observing System
<u>KARI</u>	Korea Aerospace Research Institute
<u>KIOST</u>	Korea Ocean Research & Development Institute
SOA	State Oceanic Administration (National Satellite Ocean Application Service, NSOAS, under the Ministry of Natural Resources, MNR)

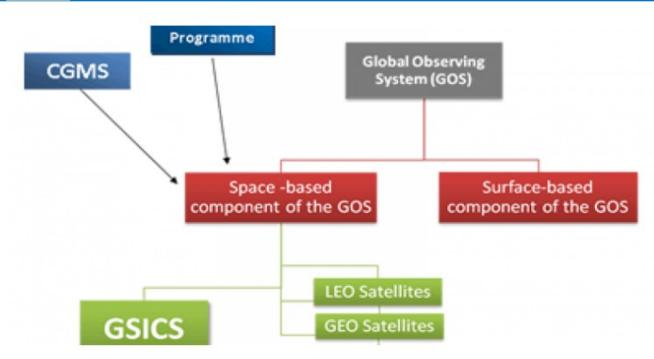




Global Space-based Inter-Calibration System

An international collaboration to monitor, improve and harmonize data quality from operational environmental satellites for climate monitoring and weather forecasting.

Home Objectives Members Structure Focal Points Links gsics.wmo.int/en/welcome



Global Space-based Inter-Calibration Sytem (GSICS) is an international collaborative effort initiated in 2005 by the World Meteorological Organization (WMO) and the Coordination Group for Meteorological Satellites (CGMS) to 1-monitor, 2-improve and 3-harmonize the quality of observations from operational weather and environmental satellites of the Global Observing System (GOS).

GSICS aims at ensuring consistent accuracy among space-based observations worldwide for climate monitoring, weather forecasting, and environmental applications.

This is achieved through a comprehensive calibration strategy which involves:

- · monitoring instrument performances,
- · operational inter-calibration of satellite instruments,
- tying the measurements to absolute references and standards, and
- recalibration of archived data







Our Work

Working Groups Virtual Constellations

Atmospheric Composition

Land Surface Imaging

Ocean Colour Radiometry

Ocean Surface Topography

Ocean Surface Vector Wind

Precipitation

Sea Surface Temperature

Ad Hoc Teams

Systems Engineering Office

Other CEOS Activities

Best Practices and Guidelines

CEOS / Our Work / Virtual Constellations / Ocean Surface Vector Wind

Ocean Surface Vector Wind

The Ocean Surface Vector Wind Virtual Constellation (OSVW-VC) fosters the availability of best quality ocean surface vector wind data for applications in short, medium, and decadal time scales in the most efficient manner through international collaboration, scientific innovation, and rigor. Strategic objectives to address this aim are:

- · Improve coordination, consolidation, and development of the collective OSVW capability
- · Achieve a more active engagement by nations operating or preparing satellite ocean surface vector winds sensors with the international wind vector community
- Maintain a strong and mutually supportive relationship with the International Ocean Vector Winds Science Team (IOVWST)
- Provide an interface to CEOS for the IOVWST.
- · Develop recommendations on the driving requirements to create, validate, and sustain the development of an international ensemble of Essential Climate Variable (ECV) measurements
- · Provide advice on and advocate to the international community for the importance of OSVW measurements
- · Develop and consolidate training on the use of scatterometer winds for different applications, as well as outreach to the general public to demonstrate the societal benefit of these data

The current status of the OSVW-VC and medium term activities and plans are laid out in the OSVW-VC Terms of Reference.

The OSVW-VC serves as the formal link between the CEOS community and the IOVWST. The IOVWST has worked for many years on making available the best quality scatterometer wind data, based on state of the art scientific and calibration/validation developments. The OSVW-VC showcases those developments and their applications to the CEOS community, which helps supporting the IOVWST, particularly with regard to calibration/validation and outreach efforts.

The OSVW-VC is also active in other international fora, such as the Coordination Group for Meteorological Satellites CGMS, where it also advocates for a sustainable operational scatterometer winds capability. Additionally, the OSVW-VC has presented its mission objectives and achievements to the International Winds Working Group IWWG.





LOGIN



ABOUT CEOS ▼ OUR WORK ▼ MEETINGS



RESOURCES ▼ CONTACT US

Q Search





CEOS / Meetings / WGCV Microwave Subgroup & G...

WGCV Microwave Subgroup & GSICS/GRWG Microwave Subgroup Meeting

DATA & TOOLS

Event Dates: July 6th - 7th, 2016

HOME

The Working Group on Calibration & Validation (WGCV) Microwave Subgroup & Global Space-based Inter-Calibration System (GSICS) & GSICS Research Working Group (GRWG)

Microwave Subgroup Meeting

Location: Beijing, China

Hosted by: The Chinese Academy of Sciences


Contact: Professor Xiaolong Dong



Center for Ocean-Atmospheric **Prediction Studies**



About Gridded Data Swath Data Derived Products Graphics Bibliography Meetings Reports Working Groups



SCATTEROMETRY & Satellite Studies

International Ocean Vector Winds Science Team Meeting Virtually via GoToMeeting, 2021



Home | Announcement | Agenda | Contacts | Location and Lodging | Sponsors | Past Meetings Abstract Submission | Edit Information | List of Attendees | Logout | Registration

https://mdc.coaps.fsu.edu/scatterometry/meeting/

Location

The meeting will take place Virtually via GoToMeeting

All asynchronous presentations will be available one week before the meeting, and must be submitted two weeks before the meeting.

February 24, March 3rd, and March 10th from 10:00 AM ET to 11:30 AM ET, 2021.

Dates:

February 24, March 3rd, and March 10th from 10:00 AM ET to 11:30 AM ET, 2021 are the dates for the main meeting.

Questions and requests for the meeting organizer(s):

Please do not hesitate to contact Mark Bourassa.

Deadlines:

Abstract deadline: January 23

Registration deadline: February 19

Presentation deadline: February 19



Coordination

- > Formal integration in IWWg under CGMS for recommendation and action
- > WMO OSCAR
- IOVWST for science/methods/ocean
- Link to CEOS VC and Working Group on Cal/Val





Way Forward

- Present CGMS-48 action at IOVWST and ask community feedback
- Present CGMS-48 action at IWWg and ask community feedback
 - Formal representation in CGMS through IWWG actions, recommendation and feedback?
 - Follow/adapt recent IWWG ToR
- Present Roadmap and Terms Of Reference of Ocean Winds contribution to CGMS-49 (end April '21)
- Discuss at CEOS



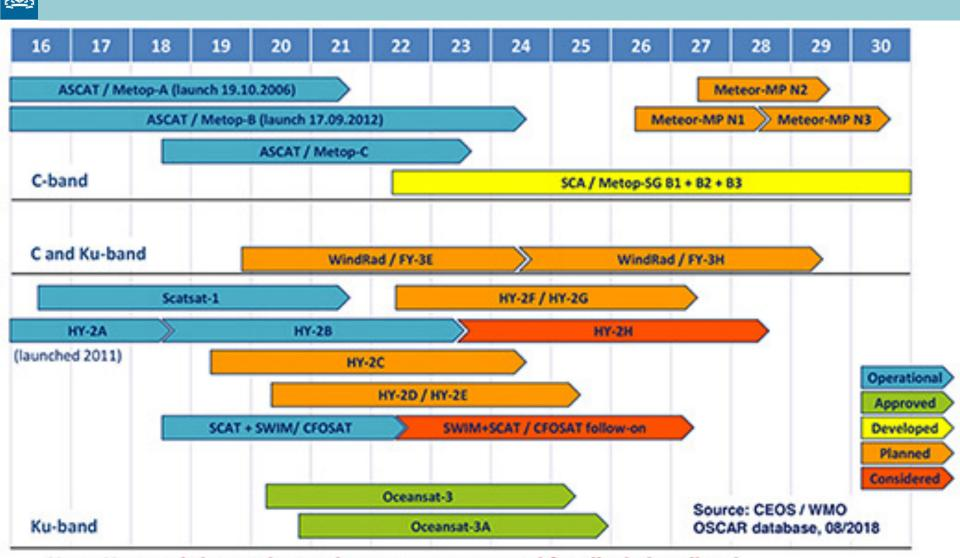


SOME BACKGROUND



(

VIRTUAL CONSTELLATION

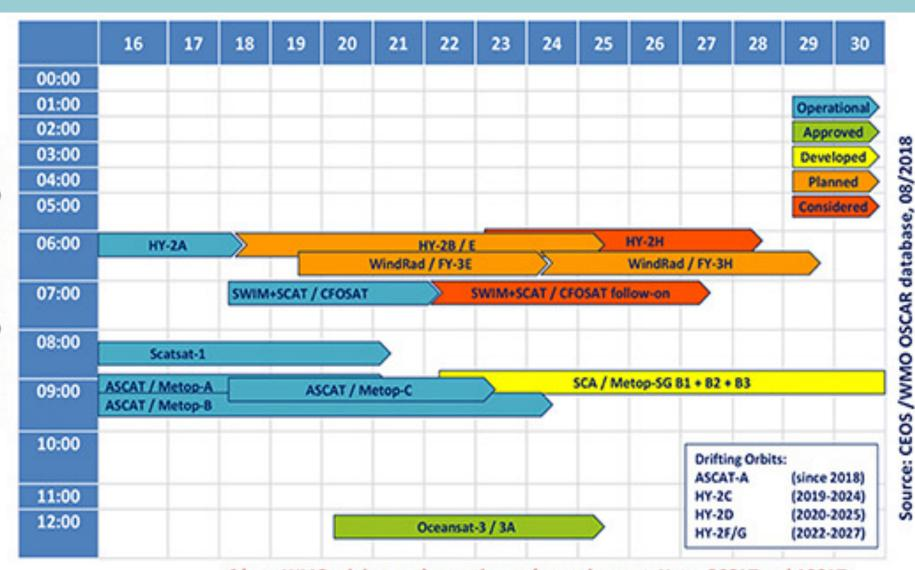


Note: Near real-time and open data access not assured for all missions listed

Operational = on orbit but does not distinguish between research and operational mission

A TA

DAILY SAMPLING CYCLE



6 hour WMO minimum observation cycle requirement. Note: OSCAT and ASCAT with only 2.5 hour separation shown to have impacts in NWP data assimilation

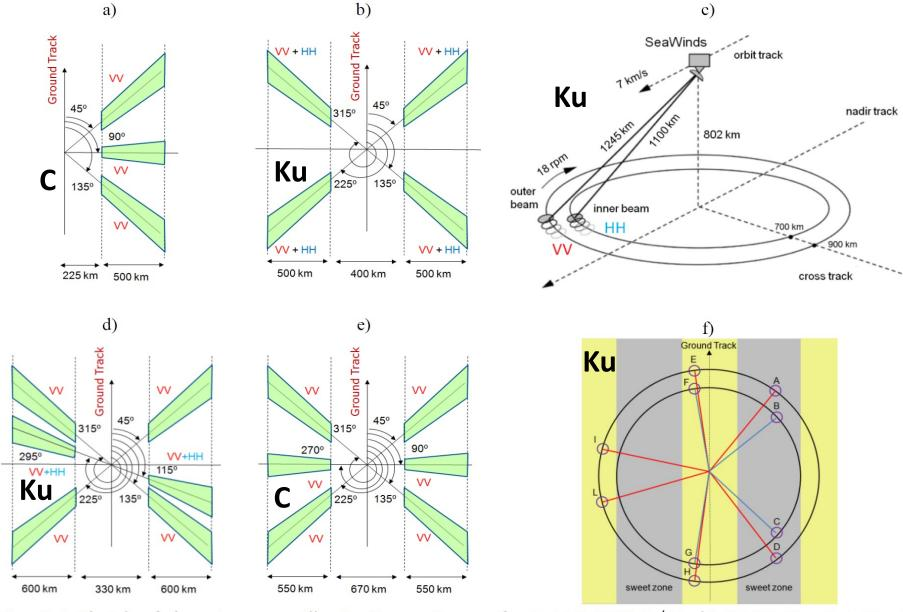


Fig. 1.4 Sketch of the microwave illumination patterns of: a) AMI (ERS-1/2); b) SASS (SeaSat-A); c) and f) SeaWinds, Oceansat-2 SCAT and HY-2A; d) NSCAT; e) MetOp ASCAT-A and B. The case a), b), d) and e) correspond to a fan beam geometry whereas c) and f) correspond to a pencil beam geometry.

Franco Fois, PhD thesis, 2015



Stress-equivalent wind

- > Radiometers/scatterometers measure ocean roughness
- Ocean roughness consists in small (cm) waves generated by air impact and subsequent wave breaking processes; depends on gravity, water mass density, surface tension s, and e.m. sea properties (assumed constant)
- Air-sea momentum exchange is described by $\tau = \rho_{air} u * u *$, the stress vector; depends on air mass density ρ_{air} , friction velocity vector u *
- Surface layer winds (e.g., u_{10}) depend on u_* , atmospheric stability, surface roughness and the presence of ocean currents
- ightharpoonup Equivalent neutral winds, u_{10N} , depend only on u_* , surface roughness and the presence of ocean currents and is currently used for backscatter geophysical model functions (GMFs)
- $u_{10S} = \sqrt{\rho_{air}} \cdot u_{10N}/\sqrt{\rho_0}$ is now used to be a better input for backscatter GMFs (stress-equivalent wind)
- This prevents regional biases against local wind references





Inconsistencies in wind references

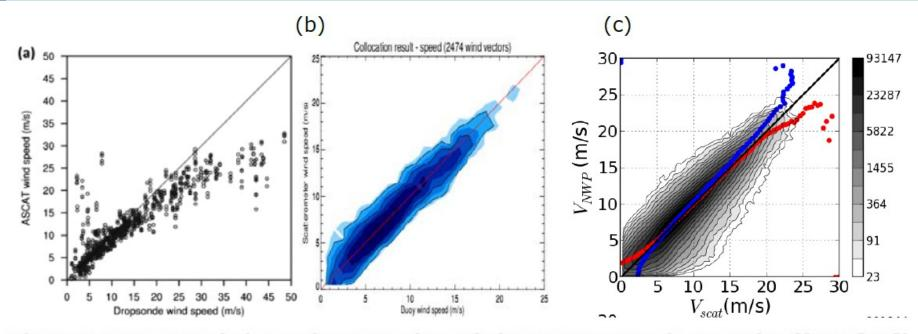


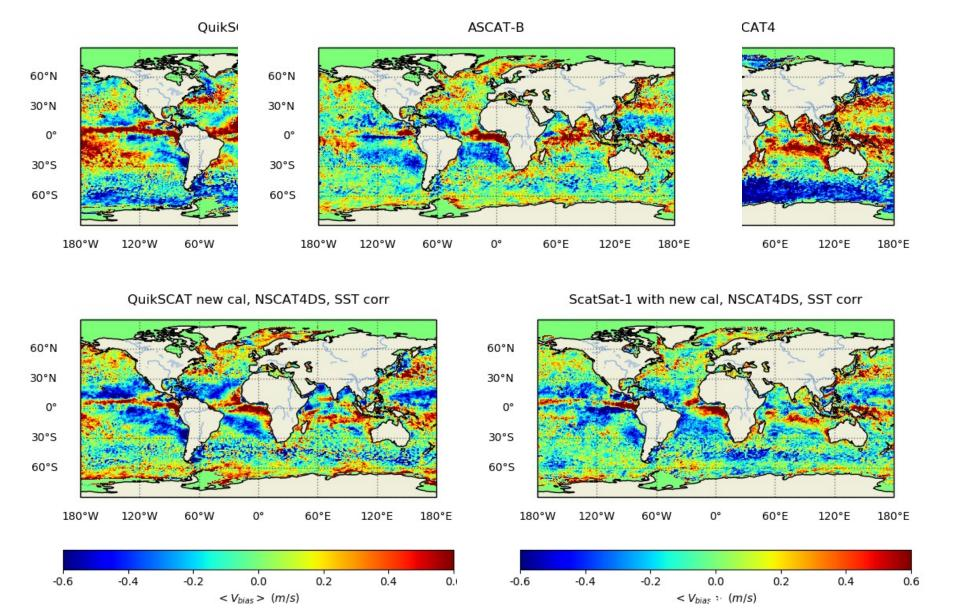
Figure 3.3: ASCAT wind speed scatter plots of a) ASCAT versus drop sondes (from [37]), b) ASCAT versus moored buoy winds and c) ECMWF NWP winds versus ASCAT. Using drop sondes, moored buoy winds and NWP references above 15 m/s may result in discrepancies due to height and position reprepresentation differences.

- Are dropsondes too high, or moored buoys and ECMWF too low at 15-25 m/s?
- EUMETSAT CHEFS project www.eumetsat.int/CHEFS and ESA MAXSS projects address this, as well as other IOVWST activities





Global wind speed biases





Model Wind Errors

- > Typically 0.5 to 1 m/s in component bias and SD (10-20%) on model scales
- ➤ Underestimation of wind turning in NWP model: surface winds more aligned to geostrophic balance above than to pressure gradient below → stable model winds are more zonal with reduced meridional flows
- Sandu (ECMWF) reports that turbulent diffusion is too large (enlarged to reduce sub-grid mesoscale variability) which helps improve the representation of synoptic cyclone development at the expense of reducing the ageostrophic wind turning angle ...
- → It is a problem that the ocean is forced in the wrong direction though
- ➤ Other processes poorly represented include 3D turbulence on scales below 500 km and wide-spread wind downbursts in (tropical) moist convection (King et al., 2017)
- → Atmospheric mesoscale variability stirs the ocean and enhances fluxes
- → Adaptive bias correction needed for data assimilation and ocean forcing

